# DERBYSHIRE COUNTY COUNCIL ORDER TEMPORARY FOOTPATH CLOSURE

# BRIDLEWAY NO.24 (WHOLE) NEWTON GRANGE & BRIDLEWAY NO.27 (PART) TISSINGTON & LEA HALL

WHEN: 6th November 2023 to 22nd December 2023.

WHERE: Close the Tissington Trail from Alsop

Station car park to Tissington Station car

park.

REASON: To facilitate public safety whilst felling

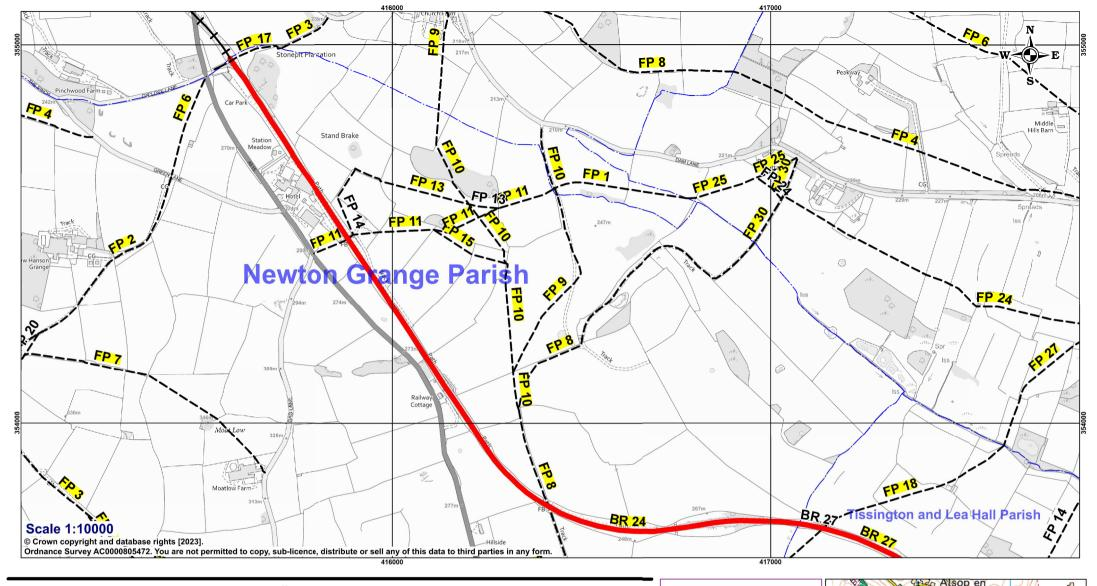
works are carried out.

ALTERNATIVE ROUTE: No alternative route is recommended.

Access will be maintained, whenever reasonably possible, on the affected length of bridleway. The bridleway will re-open as soon as the work is finished. This may be earlier than advertised. Derbyshire County Council apologises for any inconvenience caused while work takes place.

Anyone needing further information should ring Call Derbyshire 01629 533190.

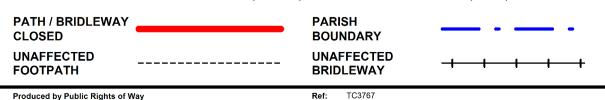
Chris Henning, Executive Director – Place, County Hall, MATLOCK, DE4 3AG.



Road Traffic Regulation Act 1984 s14

### **TEMPORARY CLOSURE**

NEWTON GRANGE BR24 (WHOLE) & TISSINGTON & LEA BR27 (PART)

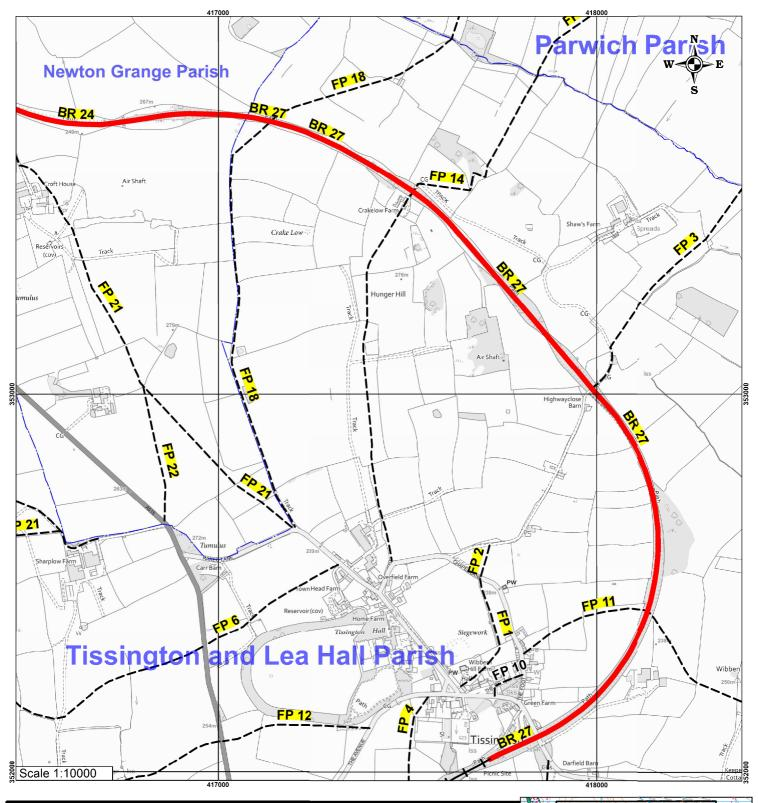




## **Chris Henning** County Hall

Derbyshire County Council Matlock DE4 3AG





Road Traffic Regulation Act 1984 s14

#### **TEMPORARY CLOSURE**

NEWTON GRANGE BR24 (WHOLE) & TISSINGTON & LEA HALL BR27

PATH/BRIDLEWAY CLOSED UNAFFECTED

**FOOTPATH** 

PARISH BOUNDARY

UNAFFECTED BRIDLEWAY





### **Chris Henning**

Executive Director - Place
Derbyshire County Council
County Hall
Matlock
DE4 3AG

Produced by Public Rights of Way

Ref: TC3767

© Crown copyright and database rights 2023. Ordnance Survey AC0000805472. You are not permitted to copy, sub-licence, distribute or sell any of this data to third parties in any form.