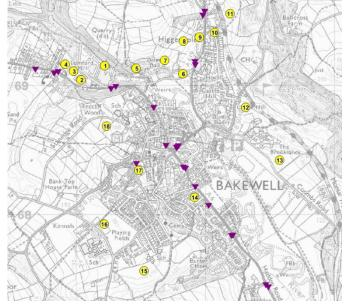


Accessibility

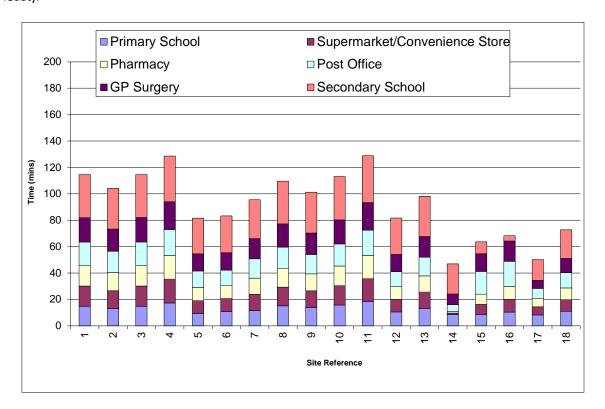
Map of Bakewell's bus stop locations



Site centroid for Mesne Lane (Site 10) is located 224m to the nearest bus stop.

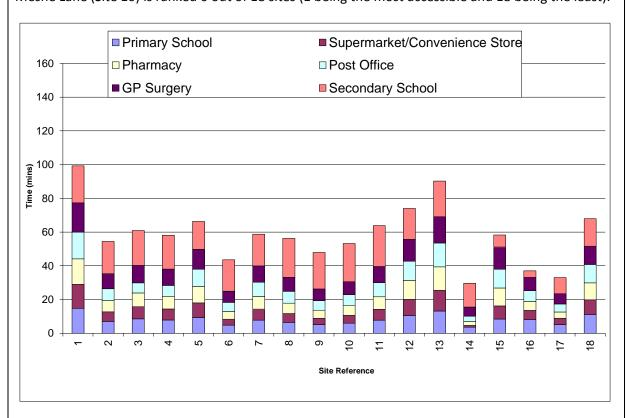
Cumulative Walking Travel Time to Access Selected 'Essential' Services

Mesne Lane (Site 10) is ranked 14 out of 18 sites (1 being the most accessible and 18 being the least).



Cumulative Bus Travel Time to Access Selected 'Essential' Services

Mesne Lane (Site 10) is ranked 6 out of 18 sites (1 being the most accessible and 18 being the least).



Local Plan policies	Core Strategy policy DS1 states that development should be located in or
	edge of Bakewell development boundary.
Public consultation	The site was put forward for consideration during the Public Consultation
	event.
Conclusion	The site scores well in terms of accessibility to essential services by bus but
	less so by walking. The site is surrounded by development and development
	here is inside the existing development boundary and would be in
	accordance with Core Strategy policy DS1. The owner has indicated a
	willingness to develop the land however there are issues with access.