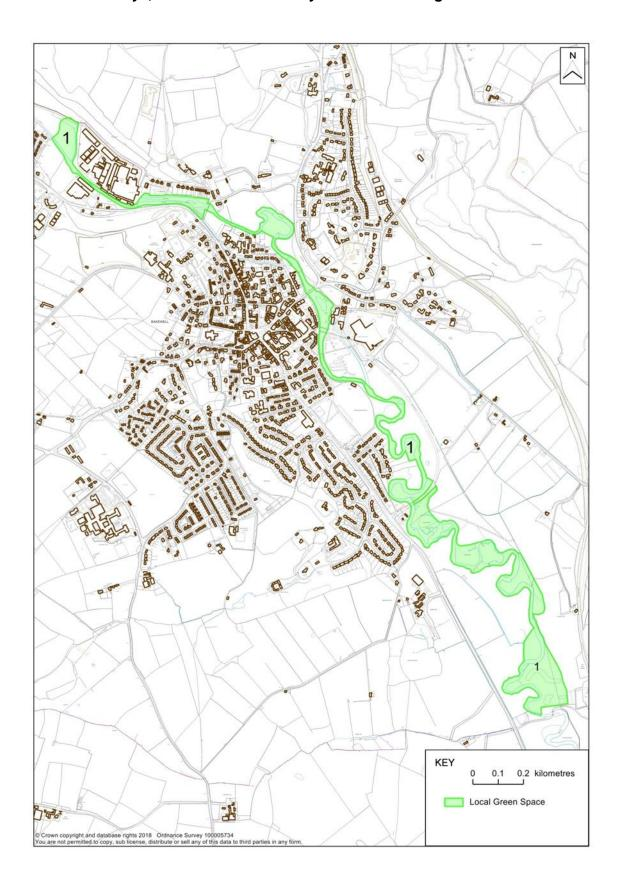
Appendix 7: Local Green Spaces

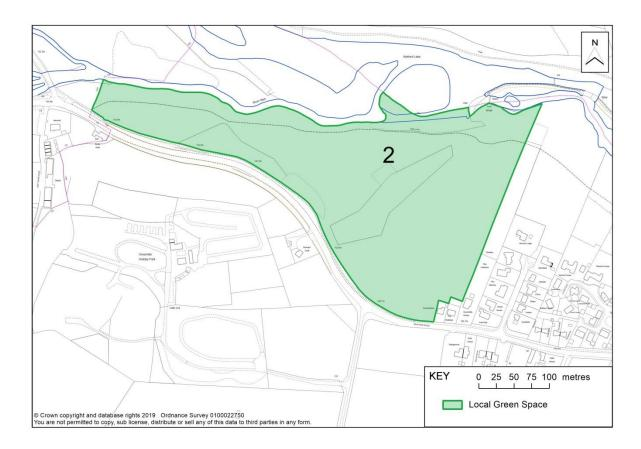
LGS1: River Wye, River Bank and Nearby Semi-Natural Vegetation



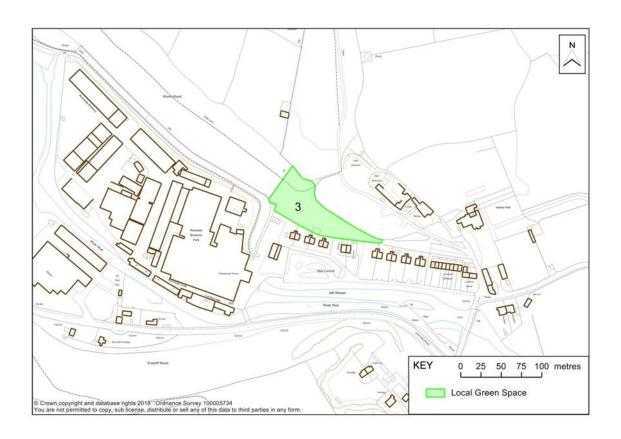
LGS1a: River Wye, River Bank and Semi-Natural Vegetation



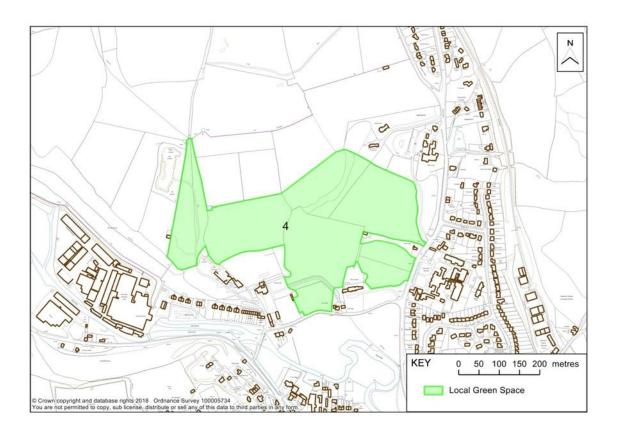
LGS2: Land West of Lakeside, Vernon Green



LGS3: Part of Worm Wood



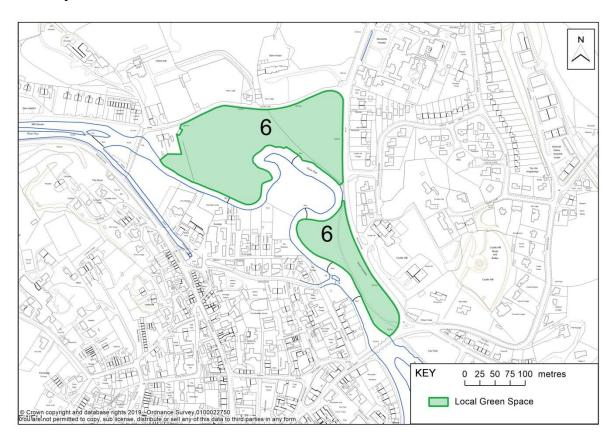
LGS4: Fields North of Holme Lane



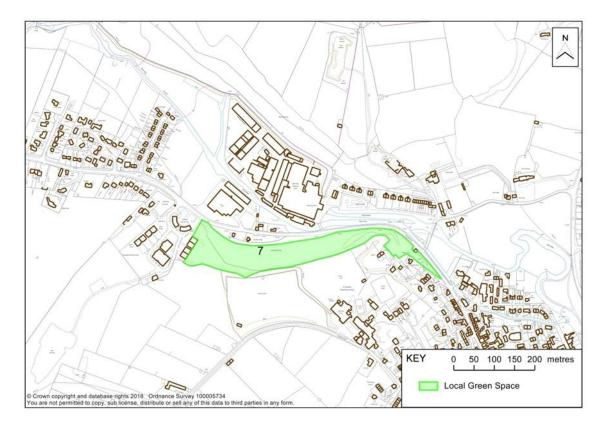
LGS5: Land near Aldern House



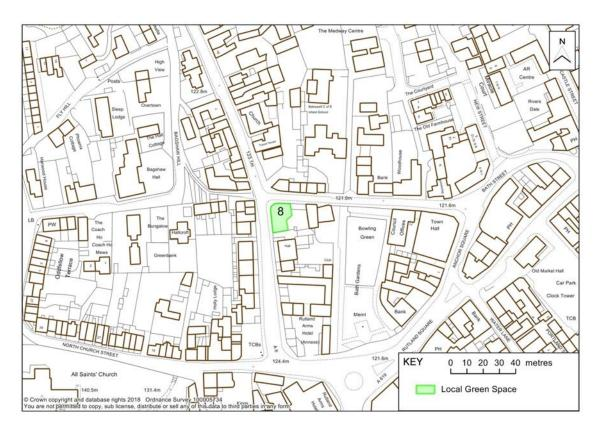
LGS6: Wyn Meadow and Scots Garden



LGS7: Endcliffe Wood



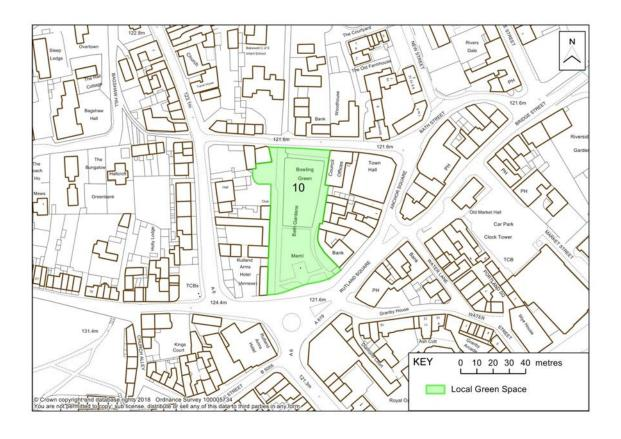
LGS8: Corner of A6 and Bath Street



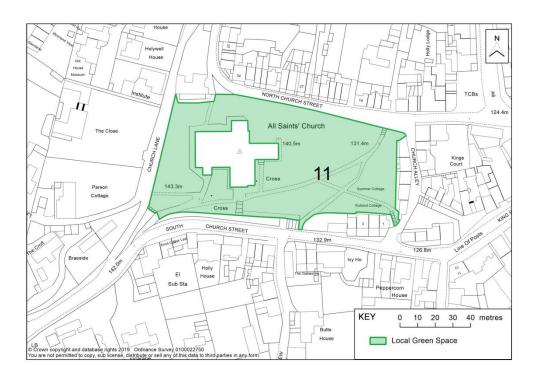
LGS9: Riverside Garden



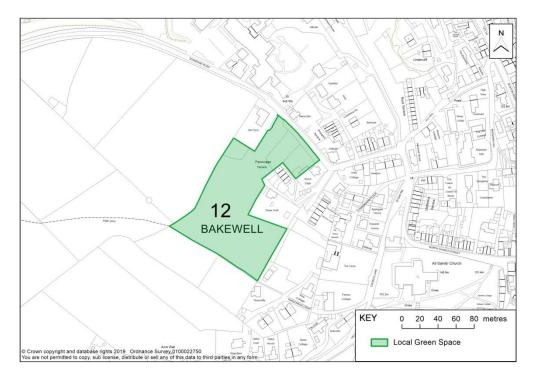
LGS10: Bath Gardens



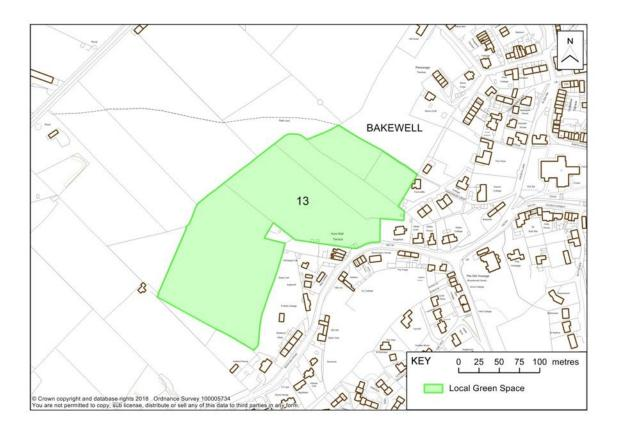
LGS11: Churchyard



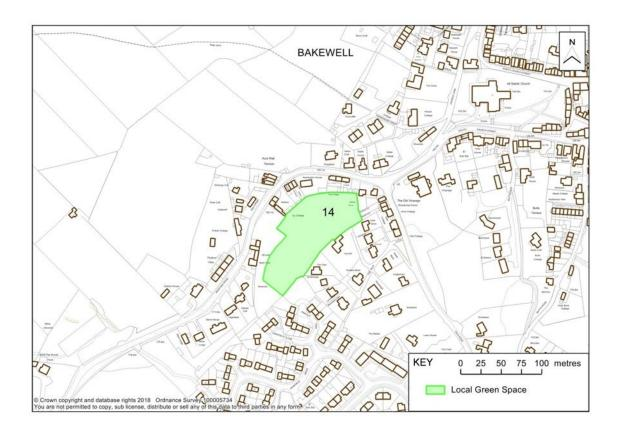
LGS12: Parsonage Field



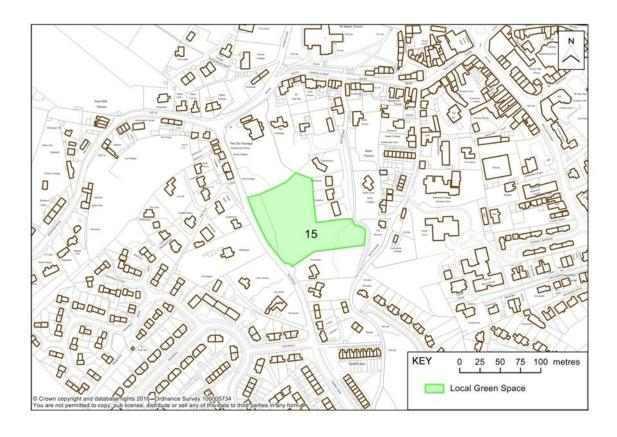
LGS13: Fields with Strip Lychets near Monyash Road (one known as Ridgefield)



LGS14: Pasture east of Monyash Road



LGS15: Former Vicarage Grounds



LGS 16: Rutland Recreation Ground



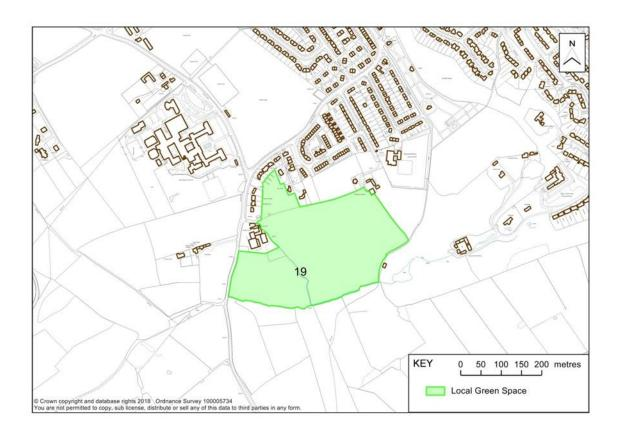
LGS 17: Catcliffe Wood



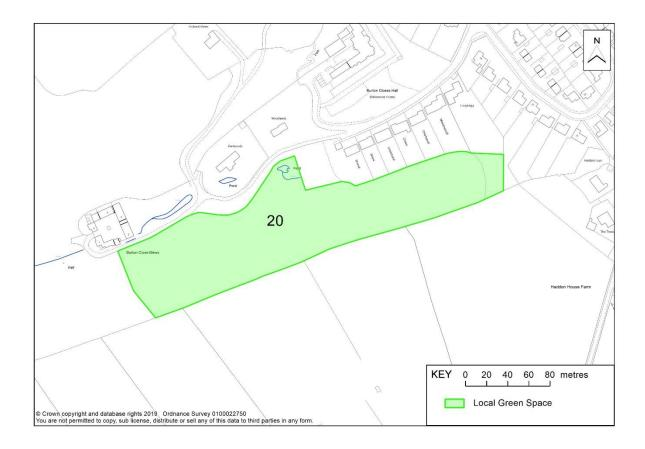
LGS 18: Cemetery



LGS 19: Land near Stoney Closes



LGS20: Wood Opposite Burton Closes



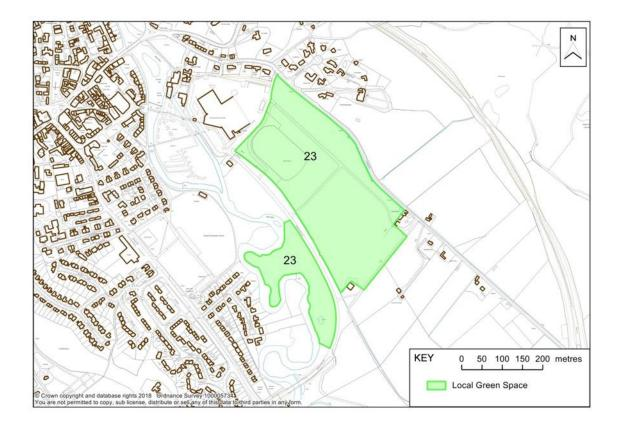
LGS21: Land Near Burton Closes



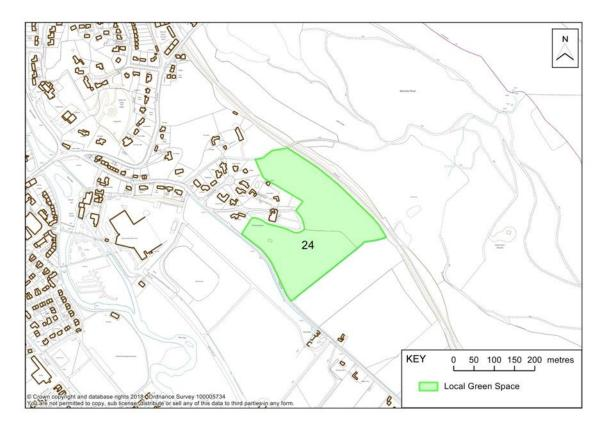
LGS22: Pasture by Haddon House



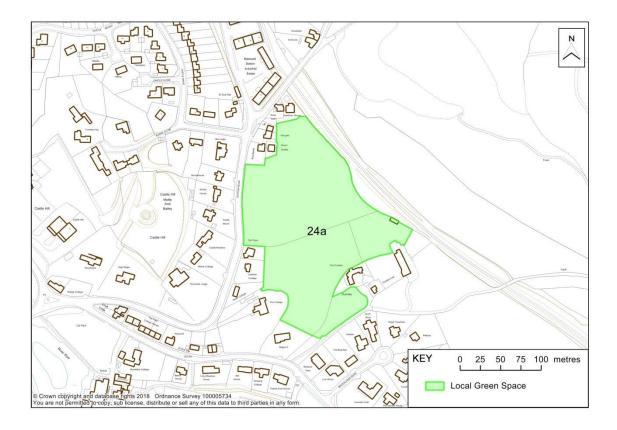
LGS23: Showground



LGS 24: Pastures east of Coombs Road

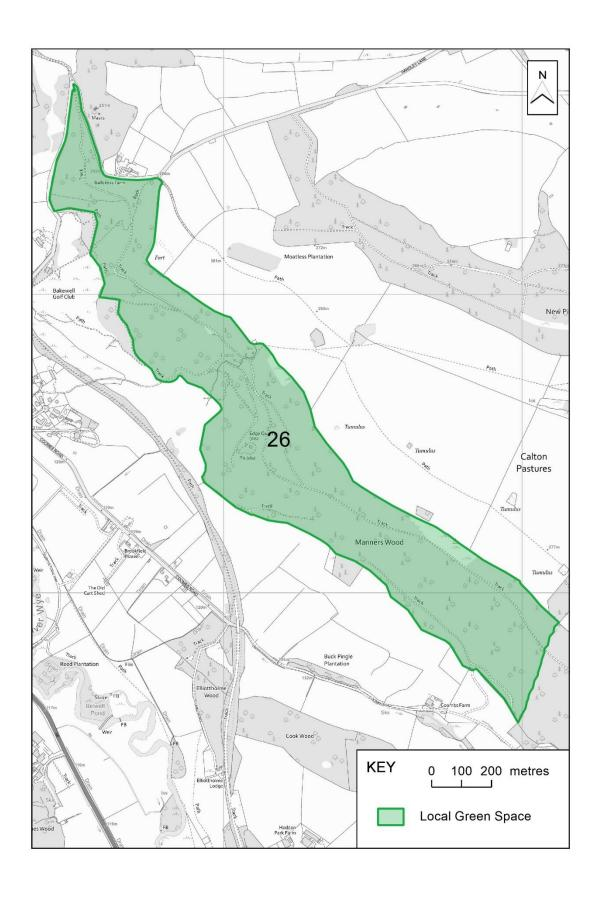


LGS 24a: Pastures East of Coombs Road

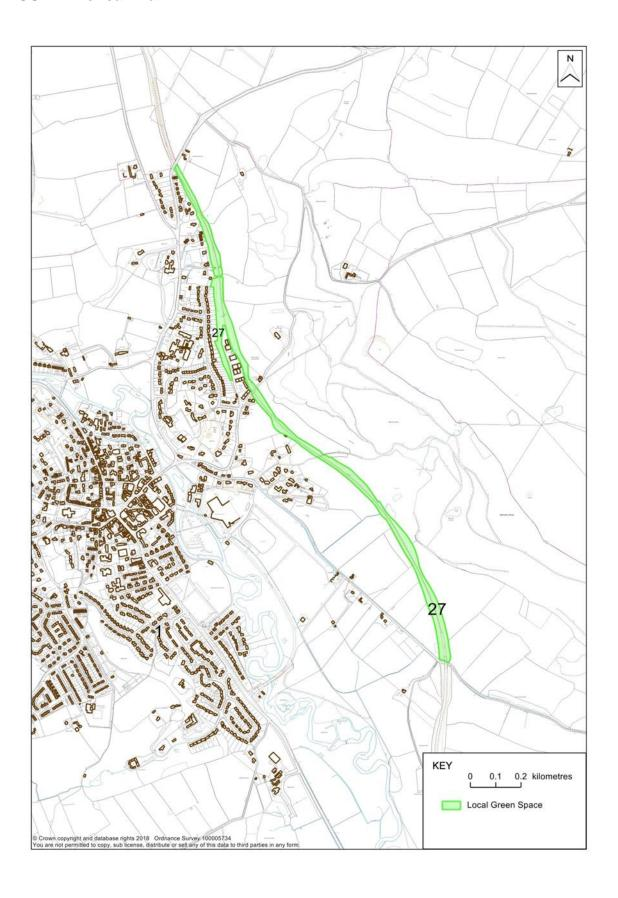


LGS 25: Castle Hill

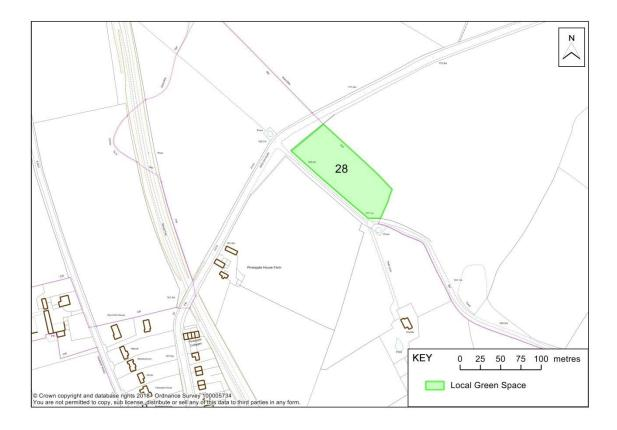




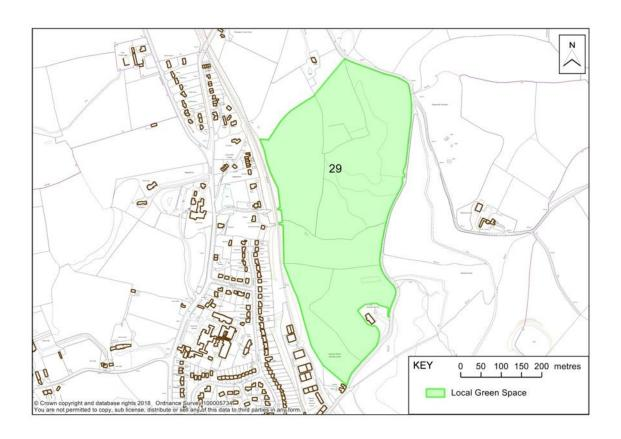
LGS 27: Monsal Trail



LGS 28: Land north of Gypsy Lane



LGS 29: Dry Hills



LGS 30: Golf Course

